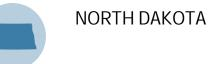


CID	Community Name	County		Init FIRM Identified		Reg-Emer Date	Tribal	CRS Entry Date	Curr Eff Date		% Disc SFHA	% Disc Non SFHA
380151#	ABERCROMBIE, CITY OF	RICHLAND COUNTY	10/29/76	12/18/09	12/18/09(M)	04/25/97	No					
380365	ABERCROMBIE, TOWNSHIP OF	RICHLAND COUNTY				02/19/10	No					
380333#	ADAMS COUNTY*	ADAMS COUNTY		01/02/87	(All Zone D)	01/02/87	No					
	INCLUDES ALL UNORGANIZED TOWNSHIPS				,							
380055A	ALEXANDER, CITY OF	MCKENZIE COUNTY	12/13/74	09/18/87	09/02/15	09/18/87	No					
380331#	ALMONT, CITY OF	MORTON COUNTY		04/19/05	(NSFHA)	07/30/86	No					
380019	AMENIA, CITY OF	CASS COUNTY			(NSFHA)	05/02/95	No					
380686	AMENIA, TOWNSHIP OF	CASS COUNTY			(NSFHA)	05/04/98	No					
380064#	AMERICUS, TOWNSHIP OF	GRAND FORKS COUNTY		12/17/10	12/17/10(M)	12/17/10	No					
380155#	ANETA, CITY OF	NELSON COUNTY	01/17/75	02/18/09	(NSFHA)	12/11/85	No					
380663#	ANTELOPE, TOWNSHIP OF	RICHLAND COUNTY	02/03/81	08/05/86	12/18/09(M)	08/05/86	No					
380639C	ARGUSVILLE, CITY OF	CASS COUNTY	09/30/80	02/19/86	01/16/15	02/19/86	No					
380156#	ARTHUR, CITY OF	CASS COUNTY	02/14/75	08/05/86	09/30/93	08/05/86	No					
380052	ASHLEY, CITY OF	MCINTOSH COUNTY	06/28/74		(NSFHA)	12/11/85	No					
380339#	BARNES COUNTY*	BARNES COUNTY		06/04/87	02/06/08	06/04/87	No					
	AND THE ORGANIZED TOWNSHIPS OF ALTA, ASHTABULA, BALDWIN, BINGHAMPTON, BRIMER, CUBA, DAZEY, ECKELSON, EDNA, ELLSBURY, GETCHELL, GRAND PRAIRIE, HOBART, MARSH, NORMA, OAKHILL, ORISKA, PIERCE, RARITAN, ROGERS, SIBLEY TR AIL, SPRINGVALE, STEWART, THORDENSKJOLD, UXBRIDGE, VALLEY, AND WEIMER											
380695#		RICHLAND COUNTY		12/18/09	(NSFHA)	12/07/09	No					
380661#		RICHLAND COUNTY	02/03/81	09/18/86	12/18/09	09/18/86	No					
380080#	BATHGATE, CITY OF	PEMBINA COUNTY	11/22/74	02/15/80	05/03/11	02/15/80	No					
	BEACH, CITY OF	GOLDEN VALLEY COUNTY	07/11/75	09/29/86	09/29/86	09/29/86	No					
		STARK COUNTY	05/24/74	09/05/79	07/05/22	09/05/79	No					
		RICHLAND COUNTY	02/03/81	08/19/86	12/18/09(M)		No					
		TRAILL COUNTY	12/16/80	08/05/86	10/16/15	08/05/86	No					
380682#	BENSON COUNTY*	BENSON COUNTY	12/10/00	05/02/95	04/16/09	05/02/95	No					
		CASS COUNTY	12/15/81	04/01/86	01/16/15	04/01/86	No					
	BERTHOLD, CITY OF	WARD COUNTY	07/11/75	01/19/00	(NSFHA)	11/14/19	No					
		MERCER COUNTY	11/23/73	01/05/78	10/16/15	01/05/78	No					
380005		BILLINGS COUNTY			(NSFHA)	03/25/86	No					
		TRAILL COUNTY	12/16/80	08/05/86	10/16/15	08/05/86	No					
		BURLEIGH COUNTY	11/08/74	09/18/85	06/06/24(>)	09/18/85	No	10/01/17	04/01/23	7	15%	05%
		BOTTINEAU COUNTY		02/04/87	(All Zone D)	02/04/87	No					
380007#		BOTTINEAU COUNTY	12/28/73	09/28/79	09/02/09	09/28/79	No					
380355A	BOWMAN COUNTY*	BOWMAN COUNTY	04/19/83	09/30/87	04/05/16	09/30/87	No					
	INCLUDES ALL UNORGANIZED TOWNSHIPS AND ORGANIZED TOWNSHIPS OF ADELAIDE, AMOR, BOYESEN, FISCHBEIN, GASCOYNE, GEM, GOLDFIELD, GRAINBELT, GRAND RIVER, HALEY, HART, LADD, LANGBERG, MARION, NEBO, RHAME, SCRANTON, STAR, STILLWATER, SUNNY SLOPE, AND WHITING											
380012A		BOWMAN COUNTY	03/29/74	07/04/88	04/05/16	07/04/88	No					
380260A		EMMONS COUNTY				03/29/99(E)	No					
380622#		RICHLAND COUNTY	01/03/83	04/01/86	12/18/09(M)	. ,	No					
380651A		CASS COUNTY		09/27/85	01/16/15	09/27/85	No					
380664#		RICHLAND COUNTY		12/18/09	12/18/09(M)		No					
380312#	BUFORD, TOWNSHIP OF	WILLIAMS COUNTY		11/04/87	11/04/87(M)	11/04/87	No					
2000170	BURLEIGH COUNTY *	BURLEIGH COUNTY	07/19/05	09/18/85	06/06/24(>)	09/18/85	No					





CID	Community Name	County	Init FHBM Identified	Init FIRM Identified	Curr Eff Map Date	Reg-Emer Date	Tribal	CRS Entry Date	Curr Eff Date		% Disc SFHA	% Disc Non SFHA
	INCLUDES ALL UNORGANIZED TOWNSHIPS AND ORGANIZED TOWNSHIPS OF APPLE CREEK, CLEAR LAKE, CROFTE, GIBBS, GLENVIEW, HAY CREEK, MENOKEN, PAINTED WOODS											
380141#	BURLINGTON, CITY OF	WARD COUNTY	04/16/76	09/15/78	01/19/00	09/15/78	No	05/01/17	10/01/23	9	05%	05%
380650#	BURLINGTON, TOWNSHIP OF	WARD COUNTY	02/19/82	02/19/82	02/15/02	02/19/82	No	05/01/17	05/01/17	8	10%	05%
380676#	BUXTON, TOWNSHIP OF	TRAILL COUNTY		04/16/09	04/16/09(M)	03/12/86	No					
380638B	CALEDONIA, TOWNSHIP OF	TRAILL COUNTY	12/16/80	08/05/86	10/16/15	08/05/86	No					
380217#	CANDO, CITY OF	TOWNER COUNTY	09/26/75	01/19/01	(NSFHA)	12/14/11	No					
380142#	CARPIO, CITY OF	WARD COUNTY	01/31/75	09/28/79	01/19/00	09/28/79	No	05/01/17	10/01/23	8	10%	05%
380218A	CARRINGTON, CITY OF	FOSTER COUNTY	05/28/76		(NSFHA)	01/30/84	No					
385362	CASS COUNTY *	CASS COUNTY	07/01/74		(NSFHA)	05/04/98	No					
380020#	CASSELTON, CITY OF	CASS COUNTY	05/24/74	05/05/81	08/03/89	05/05/81	No					
385413	CAVALIER COUNTY*	CAVALIER COUNTY	03/24/74	03/03/01	00/03/07	03/15/10(E)	No					
			OF /24/74	07/02/01	04/10/14							
380081B	CAVALIER, CITY OF	PEMBINA COUNTY	05/24/74	07/02/81	04/19/16	07/02/81	No					
380274B	CAVALIER, TOWNSHIP OF	PEMBINA COUNTY	0.1/10/71	07/02/81	04/19/16(M)	07/20/81	No					
380078#	CENTER, CITY OF	OLIVER COUNTY	04/12/74	03/04/87	09/05/90	03/04/87	No					
380648#	CENTER, TOWNSHIP OF	RICHLAND COUNTY	12/28/82	06/04/87	12/18/09	06/04/87	No					
380714#	CHIPPEWA INDIAN RESERVATION, TURTLE MOUNTAIN BAND	ROLETTE COUNTY		07/06/10	07/06/10	07/06/10	Yes					
380291#	CHRISTINE, CITY OF	RICHLAND COUNTY		12/18/09	(NSFHA)	02/16/10	No					
380698#	CHURCHS FERRY, CITY OF	RAMSEY COUNTY		12/20/00	06/20/01	05/04/98	No					
380684#	CLIFFORD, CITY OF	TRAILL COUNTY		04/16/09	(NSFHA)	05/04/98	No					
380164	COGSWELL, CITY OF	SARGENT COUNTY	01/17/75		(NSFHA)	11/05/85	No					
380058#	COLEHARBOR, CITY OF	MCLEAN COUNTY		08/19/10	(NSFHA)	05/15/84	No					
380290#	COLFAX, CITY OF	RICHLAND COUNTY		12/18/09	(NSFHA)	02/25/10	No					
380724#	COLFAX, TOWNSHIP OF	RICHLAND COUNTY		12/18/09	12/18/09	03/01/10	No					
	Township of Colfax is in the unincorporated areas of Richland County and has adopted FIRM panels 38077C0215 D, 0220 D, 0240 D, 0360 D, 0375 D, 0380 D, and 0400 D effective 12/18/2009.											
380015	COLUMBUS, CITY OF	BURKE COUNTY	06/21/74	08/19/86	08/19/86(M)	08/19/86	No					
380219#	COOPERSTOWN, CITY OF	GRIGGS COUNTY	02/21/75	12/11/79	12/11/79(M)	12/11/79	No					
380687#	CORINNE, TOWNSHIP OF	STUTSMAN COUNTY		05/24/11	(NSFHA)	05/04/98	No					
380624#	COULEE, TOWNSHIP OF	RAMSEY COUNTY		12/20/00	06/20/01	05/15/84	No					
380121#	COURTENAY, CITY OF	STUTSMAN COUNTY	12/27/74	05/24/11	(NSFHA)	03/19/12	No					
380093#	CRARY, CITY OF	RAMSEY COUNTY		06/20/01	(NSFHA)	12/11/85	No					
380625#	CREEL, TOWNSHIP OF	RAMSEY COUNTY		09/30/87	06/20/01	09/30/87	No					
380082#	CRYSTAL, CITY OF	PEMBINA COUNTY	09/13/74	01/16/81	05/03/11	01/16/81	No					
	DANTON, TOWNSHIP OF	RICHLAND COUNTY		12/18/09	12/18/09	02/19/10	No					
380717	DAVENPORT, CITY OF	CASS COUNTY				03/03/20(E)	No					
380690	DAVENPORT, TOWNSHIP OF	CASS COUNTY			(NSFHA)	05/04/98	No					
	DES LACS, CITY OF	WARD COUNTY		02/15/02	(NSFHA)	01/19/00	No					
	DEVILLO, TOWNSHIP OF	RICHLAND COUNTY		12/18/09	12/18/09	03/01/10	No					
	COMMUNITY HAS ADOPTED RICHLAND COUNTY FIRM PANELS 38077C0900 D AND 38077C0925 D EFFECTIVE 12/18/2009.					03/01/10	110					
380221#	DEVILS LAKE, CITY OF	RAMSEY COUNTY	02/21/75	08/04/87	06/20/01	08/04/87	No					
380701	DICKEY COUNTY*	DICKEY COUNTY				01/22/98(E)	No					
	DICKINSON, CITY OF	STARK COUNTY	02/01/74	06/01/78	11/04/10	06/01/78	No	05/01/18	05/01/18	9	05%	05%
	DODGE, CITY OF	DUNN COUNTY	04/25/75	08/12/80	03/01/84	08/12/80	No			1		
	DONNYBROOK, CITY OF	WARD COUNTY	10/29/76	09/28/79	01/19/00	09/28/79	No	05/01/17	10/01/23	8	10%	05%
	DRAKE, CITY OF	MCHENRY COUNTY	02/21/75	01/19/00	(NSFHA)	07/12/01	No	50, 51, 17		-		
	DRAYTON, CITY OF	PEMBINA COUNTY	05/24/74	08/01/80	04/19/16	08/01/80	No					
380276B	DRAYTON, TOWNSHIP OF	PEMBINA COUNTY	12/15/81	05/01/86	04/19/16	05/01/86	No					





NORTH DAKOTA

CID	Community Name	County		Init FIRM Identified	Curr Eff Map Date	Reg-Emer Date	Tribal	CRS Entry Date	Curr Eff Date		% Disc SFHA	% Disc Non SFHA
385371#	DUERR, TOWNSHIP OF	RICHLAND COUNTY		12/18/09	12/18/09	03/01/10	No					
	COMMUNITY ADOPTED RICHLAND COUNTY FIRM PANELS 38077C0820 D, 0825 D, 0850 D, 1000 D, AND 1025 D EFFECTIVE 12/18/2009.											
380028#	DUNN CENTER, CITY OF	DUNN COUNTY	11/22/74	12/01/83	12/01/83	12/01/83	No					
380026A	DUNN COUNTY *	DUNN COUNTY		03/01/84	12/07/17	03/01/84	No					
380103#	DUNSEITH, CITY OF	ROLETTE COUNTY	01/23/74	07/06/10	07/06/10	02/19/86	No					
380325#	DURBIN, TOWNSHIP OF	CASS COUNTY		03/18/87	01/04/02	03/18/87	No					
380320#	DWIGHT, CITY OF	RICHLAND COUNTY		12/18/09	12/18/09	02/23/10	No					
380657#	DWIGHT, TOWNSHIP OF	RICHLAND COUNTY	02/03/81	09/29/86	12/18/09(M)	09/29/86	No					
380688#	EAGLE, TOWNSHIP OF	RICHLAND COUNTY		12/18/09	12/18/09(M)	05/04/98	No					
380694A	EDDY COUNTY*	EDDY COUNTY		06/07/17	06/07/17(M)	05/04/98	No					
	INCLUDES ALL UNORGANIZED TOWNSHIPS AND THE ORGANIZED TOWNSHIPS OF BUSH, CHERRY LAKE, COLUMBIA, COLVIN, EDDY, FREEBORN, GATES, GRANDFIELD, HILLSDALE, LAKE WASHINGTON, MUNSTER, NEW ROCKFORD, PARADISE, PLEASANT PRAIRIE, ROSEFIELD, SHELDON, SUPERIOR, TIF FANY											
380223	EDGELEY, CITY OF	LAMOURE COUNTY	07/25/75	04/01/86	04/01/86(L)	04/01/86	No					
380165#	EDINBURG, CITY OF	WALSH COUNTY	01/17/75	11/02/12	(NSFHA)	11/30/83	No					
	EDMORE, CITY OF	RAMSEY COUNTY	01/1///0	06/20/01	(NSFHA)	01/30/84	No					
	ELDORADO, TOWNSHIP OF	TRAILL COUNTY	12/16/80	08/19/86	10/16/15	08/19/86	No					
	ELGIN, CITY OF	GRANT COUNTY	12/10/00	11/16/23	(NSFHA)	05/04/98	No					
380225	ELLENDALE, CITY OF	DICKEY COUNTY	09/12/75	11/10/23	(NSFHA)	03/04/90	No					
	ELM RIVER, TOWNSHIP OF	TRAILL COUNTY	12/16/80	08/05/86	10/16/15	08/05/86	No					
	EMERADO, CITY OF	GRAND FORKS COUNTY	09/10/76	02/19/86	12/17/10	02/19/86	No					
	EMMONS COUNTY*	EMMONS COUNTY	09/10/70	02/04/87		02/04/87						
300327A		EMMONS COUNTY		02/04/67	(All Zone D)	02/04/67	No					
2002//	INCLUDES ALL UNORGANIZED TOWNSHIPS					10/11/05	Ne					
380366	EMPIRE, TOWNSHIP OF	CASS COUNTY		07/01/74	(NSFHA)	12/11/85	No					
	ENDERLIN, CITY OF	RANSOM COUNTY/CASS COUNTY		07/01/74	01/19/11	06/18/71	No					
380373	EPPING, CITY OF	WILLIAMS COUNTY		12/20/00		07/24/17(E)	No					
	ESMOND, CITY OF	BENSON COUNTY		12/20/00	(NSFHA)	08/01/78	No					
	FAIRFIELD, TOWNSHIP OF	GRAND FORKS COUNTY		12/17/10	12/17/10(M)		No					
	FAIRMOUNT, CITY OF	RICHLAND COUNTY	01/02/02	12/18/09	(NSFHA)	02/26/10	No					
	FAIRMOUNT, TOWNSHIP OF	RICHLAND COUNTY	01/03/83	04/01/86	12/18/09(M)	04/01/86	No					
	FALCONER, TOWNSHIP OF	GRAND FORKS COUNTY	04/10/70	12/17/10	12/17/10	12/17/10	No	05 (01 (0)	10/01/17	-	250/	100/
	FARGO, CITY OF	CASS COUNTY	04/10/70	05/01/71	01/16/15	04/30/71	No	05/01/06	10/01/17	5	25%	10%
	FERRY, TOWNSHIP OF	GRAND FORKS COUNTY	01/17/75	12/17/10	12/17/10(M)	12/17/10	No					
	FESSENDEN, CITY OF	WELLS COUNTY	01/17/75	06/06/18	(NSFHA)	01/30/84	No					
	FLASHER, CITY OF	MORTON COUNTY	12/06/74	04/04/83	04/19/05	04/04/83	No					
	FOREST RIVER, CITY OF	WALSH COUNTY	11/22/74	05/01/80	11/02/12	05/01/80	No					
380228	FORMAN, CITY OF	SARGENT COUNTY	01/10/75	00/07/05	(NSFHA)	12/11/85	No					
	FORT RANSOM, CITY OF	RANSOM COUNTY		09/27/85	01/19/11	09/27/85	No					
	FORT YATES, CITY OF	SIOUX COUNTY	03/08/74	05/17/04	(NSFHA)	11/05/85	No					
380696A	FOSTER COUNTY*	FOSTER COUNTY		06/21/17	06/21/17(M)	05/04/98	No					
	INCLUDES ALL UNORGANIZED TOWNSHIPS AND THE ORGANIZED TOWNSHIPS OF BIRTSELL, BORDULAC, BUCEPHALIA, CARRINGTON, EASTMAN, ESTABROOK, FLORANCE, GLENFIELD, HAVEN, LARRABEE, LONGVIEW, MCHENRY, MCKINNON, MELVILLE, NORDMORE, ROLLING PRAIRIE, ROSE HILL, WYARD											
385372	FREEMAN, TOWNSHIP OF	RICHLAND COUNTY				02/19/10	No					
	FRONTIER, CITY OF	CASS COUNTY		01/16/15	01/16/15	01/16/15	No					

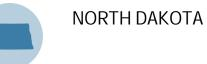




NORTH DAKOTA

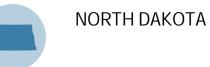
CID	Community Name	County		Init FIRM Identified		Reg-Emer Date	Tribal	CRS Entry Date	Curr Eff Date		% Disc SFHA	% Disc Non SFHA
380334	GACKLE, CITY OF	LOGAN COUNTY	03/24/78		(NSFHA)	02/29/80	No					
385412	GARDNER, CITY OF	CASS COUNTY				03/13/13(E)	No					
380266	GARDNER, TOWNSHIP OF	CASS COUNTY	01/17/75		(NSFHA)	12/11/85	No					
380669#	GARFIELD, TOWNSHIP OF	TRAILL COUNTY		04/16/09	04/16/09(M)	12/11/85	No					
380059#	GARRISON, CITY OF	MCLEAN COUNTY	12/26/75	08/19/10	08/19/10	05/15/84	No					
380677A	GASCOYNE, CITY OF	BOWMAN COUNTY		09/30/87	04/05/16	09/30/87	No					
380035#	GILBY, CITY OF	GRAND FORKS COUNTY	11/22/74	12/17/10	12/17/10(M)	04/25/97	No					
380070#	GLEN ULLIN, CITY OF	MORTON COUNTY	05/24/74	09/04/86	04/19/05	09/04/86	No					
380174	GLENBURN, CITY OF	RENVILLE COUNTY	02/14/75			12/14/01(E)	No					
380326	GOLDEN VALLEY COUNTY *	GOLDEN VALLEY COUNTY			(NSFHA)	04/12/89	No					
	INCLUDES ALL UNORGANIZED TOWNSHIPS											
380108	GOODRICH, CITY OF	SHERIDAN COUNTY	11/22/74		(NSFHA)	01/30/84	No					
380137#	GRAFTON, CITY OF	WALSH COUNTY	01/23/74	01/16/81	11/02/12	01/16/81	No					
380302#	GRAFTON, TOWNSHIP OF	WALSH COUNTY		11/02/12	11/02/12	05/01/86	No					
380033#	GRAND FORKS COUNTY *	GRAND FORKS COUNTY	09/02/80	05/01/86	12/17/10	05/01/86	No					
	INCLUDES ALL UNORGANIZED TOWNSHIPS AND THE ORGANIZED TOWNSHIPS OF AGNES, ALLENDALE, AMERICUS, AVON, BENTRU, BLOOMING, BRENNA, CHESTER, FALCONER, FERRY, GRACE, GRAND FORKS, INKSTER, LARIMORE, MEKINOCK, MICHIGAN, MORAINE, NIAGARA, TURTLE RIVER, AND UNI ON											
385365#		GRAND FORKS COUNTY	06/28/74	09/30/77	12/17/10	09/30/77	No	10/01/91	10/01/03	5	25%	10%
380715	GRAND RAPIDS, TOWNSHIP OF	LAMOURE COUNTY				07/30/99(E)	No					
380328A		GRANT COUNTY		01/02/87	11/16/23(M)	01/02/87	No					
00002011	INCLUDES ALL UNORGANIZED TOWNSHIPS			011/02/01	11/10/20(11)	01/02/07						
380364#		RICHLAND COUNTY		12/18/09	12/18/09	03/01/10	No					
	COMMUNITY ADOPTED RICHLAND COUNTY FIRM PANELS 38077C0650 D, 0810 D, 0820 D, AND 0825 D EFFECTIVE 12/18/2009.											
	GREAT BEND, CITY OF	RICHLAND COUNTY	07/30/76	06/01/98	12/18/09(M)	05/04/98	No					
380660#		RICHLAND COUNTY		12/18/09	12/18/09(M)	03/11/86	No					
380646#		TRAILL COUNTY		04/16/09	(NSFHA)	03/11/86	No					
380685	GRIGGS COUNTY* INCLUDES ALL UNORGANIZED TOWNSHIPS AND THE ORGANIZED TOWNSHIPS OF CLEARFIELD	GRIGGS COUNTY			(NSFHA)	05/04/98	No					
	HALLIDAY, CITY OF	DUNN COUNTY	11/22/74	12/01/83	06/22/98	12/01/83	No					
	HAMILTON, CITY OF	PEMBINA COUNTY	01/21/76	02/17/88	05/03/11	02/17/88	No					
	HAMPDEN, CITY OF	RAMSEY COUNTY		06/20/01	(NSFHA)	04/25/97	No					
380230#		RICHLAND COUNTY		12/18/09	(NSFHA)	05/04/98	No					
380673#		BOTTINEAU COUNTY		01/02/87	(All Zone D)	01/02/87	No					
	HARVEY, CITY OF	WELLS COUNTY	01/24/75	08/05/86	06/06/18	08/05/86	No					
380338A	HARWOOD, CITY OF	CASS COUNTY		09/30/80	01/16/15	09/30/80	No					
	HARWOOD, TOWNSHIP OF	CASS COUNTY		10/15/80	01/16/15	10/15/80	No					
380232A	HAZELTON, CITY OF	EMMONS COUNTY	01/17/75		(NSFHA)	01/30/84	No					
					10/1/115	10/10/77	No					
		MERCER COUNTY	11/23/73	12/15/77	10/16/15	12/15/77	110					
380071B	HEBRON, CITY OF	MORTON COUNTY	11/23/73 06/28/74	12/15/77 09/05/79	10/16/15	09/05/79	No					
380071B	HEBRON, CITY OF											
380071B 385373# 380621B	HEBRON, CITY OF HELENDALE, TOWNSHIP OF HERBERG, TOWNSHIP OF	MORTON COUNTY		09/05/79	10/16/15	09/05/79	No					
380071B 385373# 380621B	HEBRON, CITY OF HELENDALE, TOWNSHIP OF HERBERG, TOWNSHIP OF	MORTON COUNTY RICHLAND COUNTY	06/28/74	09/05/79 12/18/09	10/16/15 12/18/09	09/05/79 02/19/10	No No					
380071B 385373# 380621B	HEBRON, CITY OF HELENDALE, TOWNSHIP OF HERBERG, TOWNSHIP OF HETTINGER COUNTY*	MORTON COUNTY RICHLAND COUNTY TRAILL COUNTY	06/28/74	09/05/79 12/18/09 08/05/86	10/16/15 12/18/09 10/16/15	09/05/79 02/19/10 08/05/86	No No No					
380071B 385373# 380621B 380293# 380233	HEBRON, CITY OF HELENDALE, TOWNSHIP OF HERBERG, TOWNSHIP OF HETTINGER COUNTY* HETTINGER,CITY OF	MORTON COUNTY RICHLAND COUNTY TRAILL COUNTY HETTINGER COUNTY	06/28/74	09/05/79 12/18/09 08/05/86 02/19/87	10/16/15 12/18/09 10/16/15 03/02/12	09/05/79 02/19/10 08/05/86 02/19/87	No No No					
380071B 385373# 380621B 380293# 380233 380132#	HEBRON, CITY OF HELENDALE, TOWNSHIP OF HERBERG, TOWNSHIP OF HETTINGER COUNTY* HETTINGER,CITY OF HILLSBORO, CITY OF	MORTON COUNTY RICHLAND COUNTY TRAILL COUNTY HETTINGER COUNTY ADAMS COUNTY	06/28/74	09/05/79 12/18/09 08/05/86 02/19/87 03/04/87	10/16/15 12/18/09 10/16/15 03/02/12 03/04/87(M)	09/05/79 02/19/10 08/05/86 02/19/87 03/04/87	No No No No No					
380071B 385373# 380621B 380293# 380233 380132# 380180A	HEBRON, CITY OF HELENDALE, TOWNSHIP OF HERBERG, TOWNSHIP OF HETTINGER COUNTY* HETTINGER,CITY OF HILLSBORO, CITY OF HOPE, CITY OF	MORTON COUNTY RICHLAND COUNTY TRAILL COUNTY HETTINGER COUNTY ADAMS COUNTY TRAILL COUNTY	06/28/74 12/16/80 07/11/75 11/16/73	09/05/79 12/18/09 08/05/86 02/19/87 03/04/87 09/27/85	10/16/15 12/18/09 10/16/15 03/02/12 03/04/87(M) 04/16/09	09/05/79 02/19/10 08/05/86 02/19/87 03/04/87 09/27/85	No No No No No No					





CID	Community Name	County	Init FHBM Identified	Init FIRM Identified		Reg-Emer Date	Tribal	CRS Entry Date	Curr Eff Date	% Disc SFHA	% Disc Non SFHA
380672#	IBSEN, TOWNSHIP OF	RICHLAND COUNTY		12/18/09	12/18/09(M)	03/12/86	No				
380386	ISLAND PARK, TOWNSHIP OF	RANSOM COUNTY		09/27/85	01/19/11	04/20/23	No				
	The township has its own land use authority. It lies wholly within Ransom County and surrounds the town of Lisbon. Use Ransom County panels 38073C0410D;38073C0420D;38073C0429D;3 8073C0430D;38073C0433D;38073C0437D;38 073C0440D;38073C0441D;38073C0445D;3 8073C0600D;38073C0625D.										
385366B	JAMESTOWN, CITY OF	STUTSMAN COUNTY	05/26/72	07/01/74	06/07/17	05/26/72	No				
380281B	JOLIETTE, TOWNSHIP OF	PEMBINA COUNTY	12/08/81	05/01/86	04/19/16	05/01/86	No				
380048#	KARLSRUHE, CITY OF	MCHENRY COUNTY	01/10/75	09/22/99	(NSFHA)	09/22/99	No				
380001#	KATHRYN, CITY OF	BARNES COUNTY	11/22/74	07/19/82	02/06/08	07/19/82	No				
380644B	KELSO, TOWNSHIP OF	TRAILL COUNTY	12/16/80	08/05/86	10/16/15	08/05/86	No				
380234#	KENMARE, TOWNSHIP OF	WARD COUNTY	05/02/75	01/01/87	01/19/00	01/01/87	No				
380123#	KENSAL, CITY OF	STUTSMAN COUNTY	12/20/74	11/20/79	05/24/11	11/20/79	No				
380030#		DUNN COUNTY	06/28/74	12/01/83	04/17/89	12/01/83	No				
380182	KINDRED, CITY OF	CASS COUNTY	02/21/75		(NSFHA)	12/11/85	No				
380297#	LAKEVILLE, TOWNSHIP OF	GRAND FORKS COUNTY		12/17/10	12/17/10(M)	12/17/10	No				
380075#	LAKOTA, CITY OF	NELSON COUNTY	12/26/75	02/18/09	(NSFHA)	05/04/98	No				
380658#	LAMARS, TOWNSHIP OF	RICHLAND COUNTY		12/18/09	12/18/09(M)	03/11/86	No				
380086		LAMOURE COUNTY				08/29/05(E)	No				
380042#		LAMOURE COUNTY	11/16/73	03/25/80	03/25/80(M)	03/21/80	No				
380025#	LANGDON, CITY OF	CAVALIER COUNTY	06/28/74	08/05/86	05/05/03	08/05/86	No				
380184#	LANSFORD, CITY OF	BOTTINEAU COUNTY	02/14/75	08/12/80	09/02/09(M)	08/12/80	No				
380309#	LEBANON, TOWNSHIP OF	MCHENRY COUNTY	09/18/87	09/18/87	07/18/11	09/18/87	No				
380122#	LEVANT, TOWNSHIP OF	GRAND FORKS COUNTY		12/17/10	12/17/10(M)	12/17/10	No				
380665#	LIBERTY GROVE, TOWNSHIP OF	RICHLAND COUNTY		12/18/09	12/18/09(M)	03/12/86	No				
380237#	LIDGERWOOD, CITY OF	RICHLAND COUNTY	02/14/75	12/18/09	(NSFHA)	01/30/84	No				
385396C	LINCOLN, CITY OF	BURLEIGH COUNTY	07/19/05	07/19/05	06/06/24(>)	05/12/08	No				
380300#	LINDAAS, TOWNSHIP OF	TRAILL COUNTY	12/16/80	09/29/86	04/16/09(M)	09/29/86	No				
380032A	LINTON, CITY OF	EMMONS COUNTY	06/28/74	11/19/80	02/22/24	11/19/80	No				
380091#	LISBON, CITY OF	RANSOM COUNTY	11/23/73	09/27/85	01/19/11	09/27/85	No				
380187#	LITCHVILLE, CITY OF	BARNES COUNTY	01/17/75	11/20/79	02/06/08(M)	11/20/79	No				
380691	LOGAN COUNTY*	LOGAN COUNTY			(NSFHA)	05/04/98	No				
380004#	MADDOCK, CITY OF	BENSON COUNTY		12/20/00	(NSFHA)	05/04/98	No				
380072B	MANDAN, CITY OF	MORTON COUNTY	06/07/74	09/30/87	10/16/15	09/30/87	No				
380289#	MANTADOR, CITY OF	RICHLAND COUNTY		12/18/09	(NSFHA)	02/16/10	No				
	MANVEL, CITY OF	GRAND FORKS COUNTY	01/10/75	12/17/10	12/17/10(M)	05/04/98	No				
380023#	MAPLETON, CITY OF	CASS COUNTY	11/01/74	07/02/81	02/02/02	07/02/81	No				
		CASS COUNTY	12/08/81	10/01/86	01/16/15	10/01/86	No				
380188#	MARION, CITY OF	LAMOURE COUNTY	02/21/75	04/22/80	04/22/80(M)	04/22/80	No				
380115	MARMARTH, CITY OF	SLOPE COUNTY	11/29/74	05/01/86	05/01/86(L)	05/01/86	No				
380680#	MAX, CITY OF	MCLEAN COUNTY		08/19/10	(NSFHA)	04/12/89	No				
380133#	MAYVILLE, CITY OF	TRAILL COUNTY	01/09/74	07/19/82	04/16/09	07/19/82	No				
380301#	MAYVILLE, TOWNSHIP OF	TRAILL COUNTY	12/16/80	09/29/86	04/16/09(M)	09/29/86	No				
380716#	MAZA, CITY OF	TOWNER COUNTY		01/19/01	01/19/01	01/19/01	No				
380307#	MCHENRY COUNTY*	MCHENRY COUNTY	09/18/87	09/18/87	07/18/11	09/18/87	No				
	INCLUDES ALL UNORGANIZED TOWNSHIPS AND THE ORGANIZED TOWNSHIPS OF FALSEN AND HENDRICKSON										
380689	MCINTOSH COUNTY*	MCINTOSH COUNTY			(NSFHA)	05/04/98	No				
380311#	MCKINNEY, TOWNSHIP OF	RENVILLE COUNTY	12/02/80	03/01/87	01/19/00	03/01/87	No				
380057#	MCLEAN COUNTY*	MCLEAN COUNTY		06/04/87	08/19/10(M)	06/04/87	No				
380006#	MEDORA, CITY OF	BILLINGS COUNTY	11/29/74	09/29/89	09/29/89	09/29/89	No				





CID	Community Name	County	Init FHBM Identified	Init FIRM Identified	Curr Eff Map Date	Reg-Emer Date	Tribal	CRS Entry Date	Curr Eff Date		% Disc SFHA	% Disc Non SFHA
380162#	MEKINOCK, TOWNSHIP OF	GRAND FORKS COUNTY		12/17/10	12/17/10(M)	05/12/08	No					
	Use FIRM dated 5/1/1986 for Grand Forks County.											
380294A	MERCER COUNTY*	MERCER COUNTY	04/07/81	06/01/98	10/16/15	05/04/98	No					
380076#	MICHIGAN, CITY OF	NELSON COUNTY	01/10/75	05/27/80	02/18/09(M)	05/27/80	No					
380239	MILNOR, CITY OF	SARGENT COUNTY	01/17/75		(NSFHA)	03/18/86	No					
380240#	MINNEWAUKAN, CITY OF	BENSON COUNTY	01/17/75	12/20/00	04/16/09	05/04/98	No					
385367#	MINOT, CITY OF	WARD COUNTY	03/16/70	03/02/83	02/15/02	03/17/70	No	10/01/16	04/01/22	6	20%	10%
	MINTO, CITY OF	WALSH COUNTY	03/18/77	01/16/81	11/02/12	01/16/81	No					
380241	MOHALL, CITY OF	RENVILLE COUNTY	09/19/75		(NSFHA)	11/15/79	No					
380304#	MOORETON, CITY OF	RICHLAND COUNTY		12/18/09	12/18/09	02/18/10	No					
380654#	MOORETON, TOWNSHIP OF	RICHLAND COUNTY	02/03/81	09/18/86	12/18/09(M)		No					
380666#	MORAN, TOWNSHIP OF	RICHLAND COUNTY	02/03/81	09/18/86	12/18/09(M)	09/18/86	No					
380148B	MORTON COUNTY*	MORTON COUNTY		09/30/87	10/16/15	09/30/87	No					
	INCLUDES ALL UNORGANIZED TOWNSHIPS AND THE ORGANIZED TOWNSHIP OF CAPTAINS LANDING											
380038#	MOTT, CITY OF	HETTINGER COUNTY	01/09/74	12/08/76	03/02/12	12/15/76	No					
380656#	NANSEN, TOWNSHIP OF	RICHLAND COUNTY		12/18/09	12/18/09	03/11/86	No					
380044#	NAPOLEON, CITY OF	LOGAN COUNTY	03/14/78	05/15/80	02/19/87	05/15/80	No					
380085#	NECHE, CITY OF	PEMBINA COUNTY	11/15/74	07/16/80	05/03/11	07/16/80	No					
380683#	NELSON COUNTY*	NELSON COUNTY		05/02/95	02/18/09	05/02/95	No					
380031A	NEW ROCKFORD, CITY OF	EDDY COUNTY	11/23/73	06/01/98	06/07/17(M)	06/01/98	No					
380009#	NEWBURG, CITY OF	BOTTINEAU COUNTY	12/06/74	09/02/09	(NSFHA)	02/02/17	No					
380308#	NEWPORT, TOWNSHIP OF	MCHENRY COUNTY	09/18/87	09/18/87	07/18/11	09/18/87	No					
380268#	NOBLE, TOWNSHIP OF	CASS COUNTY		07/16/80	07/16/80	07/16/80	No					
380693#	NOGOSEK, TOWNSHIP OF	STUTSMAN COUNTY		05/24/11	(NSFHA)	05/04/98	No					
380191#	NOONAN, CITY OF	DIVIDE COUNTY	02/21/75	04/21/81	04/21/81(M)	04/21/81	No					
380670#	NORMAN, TOWNSHIP OF	TRAILL COUNTY		04/16/09	04/16/09(M)	03/12/86	No					
380264#	NORMANNA, TOWNSHIP OF	CASS COUNTY	11/12/80	09/30/87	09/30/87	09/30/87	No					
380623A	NORTH RIVER, CITY OF	CASS COUNTY		09/27/85	01/16/15	09/27/85	No					
380245#	NORTHWOOD, CITY OF	GRAND FORKS COUNTY	02/14/75	12/17/10	(NSFHA)	03/20/20	No					
380643#	NORWAY, TOWNSHIP OF	TRAILL COUNTY	12/16/80	08/05/86	04/16/09(M)	08/05/86	No					
380246	OAKES, CITY OF	DICKEY COUNTY	02/14/75		(NSFHA)	11/01/79	No					
	OAKVILLE, TOWNSHIP OF	GRAND FORKS COUNTY		12/17/10	12/17/10(M)	12/17/10	No					
	OAKWOOD, TOWNSHIP OF	WALSH COUNTY		11/02/12	11/02/12	05/01/86	No					
380077#	OLIVER COUNTY *	OLIVER COUNTY		09/30/87	09/30/87(M)	09/30/87	No					
380681A	OXBOW, CITY OF	CASS COUNTY		01/16/15	01/16/15	11/10/89	No					
	USE THE TOWNSHIP OF PLEASANT 380263 FIRM											
380139#	PARK RIVER, CITY OF	WALSH COUNTY	05/24/74	05/01/80	11/02/12	05/01/80	No					
380073#	PARSHALL, CITY OF	MOUNTRAIL COUNTY	11/29/74	03/18/86	03/18/86(M)	03/18/86	No					
380079B	PEMBINA COUNTY*	PEMBINA COUNTY		11/19/87	04/19/16	11/19/87	No					
	INCLUDES ALL UNORGANIZED TOWNSHIPS AND THE ORGANIZED TOWNSHIPS OF BATHGATE, CARLISLE, ELORA, HAMILTON, LINCOLN, NECHE, AND PEMBINA.											
	PEMBINA, CITY OF	PEMBINA COUNTY	06/19/70	06/18/71	04/19/16	11/02/77	No					
	PETERSBURG, CITY OF	NELSON COUNTY	01/17/75	05/13/80	02/18/09(M)		No					
380087	PIERCE COUNTY*	PIERCE COUNTY			(NSFHA)	05/04/98	No					
		STUTSMAN COUNTY		05/24/11	(NSFHA)	05/04/98	No					
	PLEASANT, TOWNSHIP OF	CASS COUNTY		02/03/82	01/16/15	02/03/82	No					
	PORTLAND, CITY OF	TRAILL COUNTY	05/10/74	07/19/82	04/16/09	07/19/82	No					
380016	POWERS LAKE, CITY OF	BURKE COUNTY			(NSFHA)	06/30/76	No					
	PRAIRIE ROSE, CITY OF	CASS COUNTY		01/16/15	01/16/15	06/29/85	No					
380092#	RAMSEY COUNTY*	RAMSEY COUNTY		05/02/95	06/20/01	05/02/95	No					





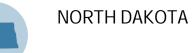
CID C	Community Name	County	Init FHBM Identified	Init FIRM Identified		Reg-Emer Date	Tribal	CRS Entry Date	Curr Eff Date		% Disc SFHA	% Disc Non SFHA
A	VCLUDES ALL UNORGANIZED TOWNSHIPS ND THE ORGANIZED TOWNSHIPS OF HAIN LAKES AND SOUTH MINNEWAUKAN											
380089# R	ANSOM COUNTY *	RANSOM COUNTY	02/24/81	09/27/85	01/19/11	09/27/85	No					
380247# R	AY, CITY OF	WILLIAMS COUNTY	08/08/75	04/29/80	04/29/80(M)	04/29/80	No					
380261D R	AYMOND, TOWNSHIP OF	CASS COUNTY	12/08/81	10/01/86	01/16/15	10/01/86	No					
380257A R	EED, TOWNSHIP OF	CASS COUNTY		10/15/80	01/16/15	10/15/80	No					
380198# R	EGENT, CITY OF	HETTINGER COUNTY	01/24/75	03/02/12	03/02/12(M)	01/30/84	No					
380324A R	EILES ACRES, CITY OF	CASS COUNTY	02/02/82	09/30/87	01/16/15	09/30/87	No					
380097 R	ENVILLE COUNTY*	RENVILLE COUNTY			(NSFHA)	05/04/98	No					
380199# R		TRAILL COUNTY/GRAND FORKS COUNTY	10/29/76	12/17/10	(NSFHA)	05/04/98	No					
380678A R	HAME, CITY OF	BOWMAN COUNTY		04/05/16	(NSFHA)	01/27/88	No					
380098# R	ICHLAND COUNTY*	RICHLAND COUNTY	02/03/81	06/01/98	12/18/09	06/01/98	No					
380101# R	OLETTE COUNTY*	ROLETTE COUNTY		07/06/10	(NSFHA)	07/06/10	No					
380104# R	OLETTE, CITY OF	ROLETTE COUNTY	03/08/74	07/06/10	(NSFHA)	07/15/85	No					
380105# R	OLLA, CITY OF	ROLETTE COUNTY	06/14/74	07/06/10	(NSFHA)	01/30/84	No					
380641# R	OSEVILLE, TOWNSHIP OF	TRAILL COUNTY	12/16/80	09/29/86	04/16/09(M)	09/29/86	No					
380088# R	UGBY, CITY OF	PIERCE COUNTY	03/22/74	07/16/79	03/16/92	07/16/79	No					
380200 R	UTLAND, CITY OF	SARGENT COUNTY	01/10/75		(NSFHA)	01/30/84	No					
380298# R	YE, TOWNSHIP OF	GRAND FORKS COUNTY		12/17/10	12/17/10(M)	12/03/09	No					
C	YE TOWNSHIP ADOPTED GRAND FORKS OUNTY FIRM DATED 05/01/1986, PANEL 80033 0008B.											
380295 S	ARGENT COUNTY*	SARGENT COUNTY			(NSFHA)	05/04/98	No					
380314 S	AUK VALLEY, TOWNSHIP OF	WILLIAMS COUNTY			(NSFHA)	05/15/84	No					
380145# S	AWYER, CITY OF	WARD COUNTY	01/31/75	03/28/79	01/19/00	09/28/79	No	05/01/17	10/01/23	8	10%	05%
380014A S	CRANTON, CITY OF	BOWMAN COUNTY	11/22/74	09/30/87	04/05/16	09/30/87	No					
380329 S	ENTINEL BUTTE, CITY OF	GOLDEN VALLEY COUNTY			(NSFHA)	03/11/86	No					
380359# S	HELDON, CITY OF	RANSOM COUNTY		01/19/11	(NSFHA)	12/15/11	No					
380204 S	HERWOOD, CITY OF	RENVILLE COUNTY	02/14/75		(NSFHA)	08/31/11	No					
380321# S	IOUX COUNTY *	SIOUX COUNTY		01/16/87	(All Zone D)	01/16/87	No					
	here are no unincorporated areas in the ounty.											
		SLOPE COUNTY			(NSFHA)	03/25/86	No					
A C H M B C C V	NCLUDES ALL UNORGANIZED TOWNSHIPS ND THE ORGANIZED TOWNSHIPS OF UCKLIN, CARROLL, CASH, CEDAR CREEK, ONNOR, CRAWFORD, DOVER, HARPER, IUGHES, HUME, MINERAL SPRINGS, 10ORD, MOUND, PEACEFUL VALLEY, RAINY UTTE, SAND CREEK, SHEETS, SLOPE, ENTER, SUNS HINE, WHITE LAKE, AND /OODBERRY					or (01/02						
	,		44 /00/71	06/04/87	05/17/04	06/04/87	No					
		BOTTINEAU COUNTY	11/29/74	03/18/86	09/02/09(M)		No					
	·	STARK COUNTY	04/28/81	02/19/86	11/04/10(M)		No					
		BENSON COUNTY	00/00/70	12/20/00	04/16/09	05/04/98	Yes					
	•	STUTSMAN COUNTY	03/20/79	09/30/82	05/24/11	09/30/82	No					
		ROLETTE COUNTY	12/06/74	07/06/10	07/06/10	10/01/86	No					
		SIOUX COUNTY		05/17/04	05/17/04	05/04/98	Yes					
		CASS COUNTY	A 105 (5)	07/05/82	01/16/15	07/05/82	No					
		STARK COUNTY	11/09/71	11/09/71	07/05/22	11/05/71	No					
	,	TRAILL COUNTY	12/16/80	08/05/86	10/16/15	08/05/86	No					
		STEELE COUNTY		09/21/23	09/21/23(M)		No					
		KIDDER COUNTY	02/21/75		(NSFHA)	05/04/98	No					
380252A S	TRASBURG, CITY OF	EMMONS COUNTY	02/14/75		(NSFHA)	04/25/97	No					





CID	Community Name	County	Init FHBM Identified	Init FIRM Identified		Reg-Emer Date	Tribal	CRS Entry Date	Curr Eff Date		% Disc SFHA	% Disc Non SFHA
380127#	STREETER, CITY OF	STUTSMAN COUNTY	11/22/74	05/24/11	(NSFHA)	04/25/97	No					
380119B	STUTSMAN COUNTY*	STUTSMAN COUNTY		05/24/11	06/07/17	05/24/11	No					
	INCLUDES ALL UNORGANIZED TOWNSHIPS AND THE ORGANIZED TOWNSHIPS OF ALEXANDER, ASHLAND, BLOOM, BLOOMENFIELD, BUCHANAN, CHICAGO, CONKLIN, CORWIN, COURTENAY, CUSATOR, DEER LAKE, DURHAM, EDMUNDS, ELDRIDGE, FLINT, FRIED, GERBER, GERMANIA, GLACIER, GRAY, GR IFFIN, HIDDEN, HOMER, IOSCO, JIM RIVER VALLEY, KENSAL, LENTON, LIPPERT, LOWERY, LYON, MANNS, MARSTONMOOR, MIDWAY, MONTPELIER, MOON LAKE, NEWBURY, PARIS, PETERSON, PINGREE, PIPESTEM VALLEY, PLAINVIEW, ROSE, ROUND TOP, SEVERN, SHARLOW, SINCLAIR, SPIRIT WOOD, ST PAUL, STIRTON, STREETER, STRONG, SYDNEY, VALLEY SPRING,			00/21/11								
	WADSWORTH, WALTERS, WELD, WINDSOR,											
000/744	WINFIELD, WOODBURY, YPSILANTI		00/00/01	00/10/0/	40/40/00	00/40/07						
	SUMMIT, TOWNSHIP OF	RICHLAND COUNTY	02/03/81	08/19/86	12/18/09	08/19/86	No					
	SURREY, CITY OF	WARD COUNTY	06/27/75	01/19/00	(NSFHA)	10/16/17	No					
	SYKESTON, CITY OF	WELLS COUNTY	01/17/75		(NSFHA)	11/12/85	No					
	TAYLOR, CITY OF	STARK COUNTY	11/05/76	08/12/80	11/04/10(M)		No					
380208#	THOMPSON, CITY OF	GRAND FORKS COUNTY	02/14/75	06/19/85	12/17/10	06/19/85	No					
380721A	THREE AFFILIATED TRIBES, FORT BERTHOLD RESERVATION	MOUNTRAIL COUNTY/MERCER COUNTY/MCLEAN		08/19/10	10/16/15(M)	08/19/10	Yes					
200147#		COUNTY/MCKENZIE COUNTY/DUNN COUNTY	07/20/24	04/05/00	04/05/00	04/05/00	No					
380147#	TIOGA, CITY OF	WILLIAMS COUNTY	06/28/74	04/05/88	04/05/88	04/05/88	No					
380699#	TOWNER COUNTY*	TOWNER COUNTY	10/1//00	01/19/01	01/19/01	05/04/98	No					
380130B	TRAILL COUNTY* INCLUDES ALL UNORGANIZED TOWNSHIPS AND THE TOWNSHIP OF NORWAY	TRAILL COUNTY	12/16/80	04/16/09	10/16/15	05/04/98	No					
380679#	TRENTON, TOWNSHIP OF	WILLIAMS COUNTY		11/04/87	11/04/87(M)	11/04/87	No					
380299#	TURTLE RIVER, TOWNSHIP OF	GRAND FORKS COUNTY		12/17/10	12/17/10(M)		No					
380041	TUTTLE. CITY OF	KIDDER COUNTY	11/29/74	01/03/01	(NSFHA)	01/03/01	No					
	UNDERWOOD, CITY OF	MCLEAN COUNTY	10/15/76	08/19/10	(NSFHA)	01/30/84	No					
	UPHAM, CITY OF	MCHENRY COUNTY	12/06/74	01/19/00	(NSFHA)	09/06/02	No					
	VALLEY CITY, CITY OF	BARNES COUNTY	02/08/74	09/28/84	02/06/08	09/28/84	No	05/01/17	05/01/17	9	05%	05%
	VELVA, CITY OF	MCHENRY COUNTY	03/22/74	08/15/77	07/18/11	08/15/77	No			-		
	VELVA, TOWNSHIP OF	MCHENRY COUNTY		09/18/87	07/18/11	09/18/87	No					
380322#	VIKING, TOWNSHIP OF	TRAILL COUNTY	12/16/80	09/04/86	04/16/09(M)		No					
	VIKING, TOWNSHIP OF	RICHLAND COUNTY		12/18/09	12/18/09	03/01/10	No					
	COMMUNITY ADOPTED RICHLAND COUNTY FIRM PANELS 38077C0170 D, 0190 D, 0195 D, 0215 D, 0220 D, 0325 D, 0350 D, 0360 D, AND 0375 D EFFECTIVE 12/18/2009.											
380317#	VILLARD, TOWNSHIP OF	MCHENRY COUNTY	09/18/87	09/18/87	07/18/11	09/18/87	No					
380100#	WAHPETON, CITY OF	RICHLAND COUNTY	06/28/74	06/04/87	12/18/09	06/04/87	No					
380652#	WALBURG, TOWNSHIP OF	CASS COUNTY		05/04/87	05/04/87(M)	05/04/87	No					
380637#	WALCOTT, CITY OF	RICHLAND COUNTY	04/01/80	12/18/09	(NSFHA)	02/19/10	No					
380340#	WALCOTT, TOWNSHIP OF	RICHLAND COUNTY	12/28/82	09/29/86	12/18/09	09/29/86	No					
380659#	WALDO, TOWNSHIP OF	RICHLAND COUNTY		12/18/09	12/18/09	12/11/85	No					
380254#	WALHALLA, CITY OF	PEMBINA COUNTY	01/31/75	04/15/80	05/03/11	04/15/80	No					
380135#	WALSH COUNTY *	WALSH COUNTY	05/05/81	05/01/86	11/02/12	05/01/86	No					
	INCLUDES ALL UNORGANIZED TOWNSHIPS AND THE ORGANIZED TOWNSHIPS OF ACTON, ARDOCH, CLEVELAND,											





CID	Community Name	County		Init FIRM Identified		•	Tribal	CRS Entry Date	Curr Eff Date		% Disc SFHA	% Disc Non SFHA
	FARMINGTON, FERTILE, FOREST RIVER, GOLDEN, HARRISTON, KENSINGTON, LAMPTON, MARTIN, MEDFORD, OPS, PRAIRIE CENTRE, PULASKI, RUSHFORD, ST ANDREWS, SAUTER, SHEPHE RD, SILVESTA, TIBER, VERNON, VESTA, WALSHVILLE											
385370#	WARD COUNTY *	WARD COUNTY	03/16/70	10/15/76	02/15/02	10/15/76	No	05/01/17	10/01/23	8	10%	05%
	INCLUDES ALL UNORGANIZED TOWNSHIPS AND THE ORGANIZED TOWNSHIPS OF AFTON, ANNA, BADEN, BERTHOLD, BRILLIAN, CAMERON, CARBONDALE, CARPIO, DENMARK, DES LACS, ELMDALE, EUREKA, EVERGREEN, FOXHOLM, FREEDOM, GREELY, GREENBUSH, HARRISON, HILTON, IOTA FLAT, KI RKELIE, LINTON, LUND, MCKINLEY, NEDROSE, NEW PRAIRIE, ORLIEN, REE, RICE LAKE, RYDER, SAUK PRAIRIE, SAWYER, SPENCER, SPRING LAKE, ST MARYS, SUNDRE, SURREY, TATMAN, TORNING, VANG, WATERFORD, AND WILLIS											
380265C	WARREN, TOWNSHIP OF	CASS COUNTY	11/24/81	05/01/86	01/16/15	05/01/86	No					
380706#	WARWICK, CITY OF	BENSON COUNTY		06/20/01	(NSFHA)	05/29/02	No					
380063#	WASHBURN, CITY OF	MCLEAN COUNTY	03/22/74	08/19/10	08/19/10	08/19/10	No					
380344A	WATFORD CITY, CITY OF	MCKENZIE COUNTY	06/05/79	09/30/87	09/02/15	09/30/87	No					
380389	WEBSTER TOWNSHIP, TOWNSHIP OF	RAMSEY COUNTY				01/18/24	No					
	WEBSTER TOWNSHIP IS LOCATED ON											
2052744	RAMSEY COUNTY FIRM PANEL 38071C0150D			06/06/10	06/06/10	01/01/00	No					
385374A	WELLS COUNTY INCLUDES ALL UNORGANIZED TOWNSHIPS	WELLS COUNTY		06/06/18	06/06/18	01/21/20	No					
	AND THE ORGANIZED TOWNSHIPS OF BILODEAU, BREMEN, BULL MOOSE, CATHAY, CHASELEY, CRYSTAL LAKE, DELGER, FAIRVILLE, FORWARD, FRAM, GERMANTOWN, HAALAND, HAMBURG, HAWKSNEST, HEIMDAL, HILLSDALE, JOHNSON, LYNN, MANFRED, NOR WAY LAKE, OSHKOSH, PONY GULCH, PROGRESS, RUSLAND, SILVER LAKE, SOUTH COTTONWOOD, SPEEDWELL, ST ANNA, SYKESTON, VALHALLA, WELLS, WEST NORWAY, WEST ONTARIO, WESTERN, AND WOODWARD											
380024A	WEST FARGO, CITY OF	CASS COUNTY	06/07/74	05/01/86	01/16/15	04/17/78	No					
380074	WHITE EARTH, CITY OF	MOUNTRAIL COUNTY	12/20/74	10/01/86	10/01/86(L)		No					
380146	WILLIAMS COUNTY* INCLUDES ALL UNORGANIZED TOWNSHIPS AND THE ORGANIZED TOWNSHIPS OF BROOKLYN, BULL BUTTE, DRY FORK, EQUALITY, MISSOURI RIDGE, PHERRIN, PLEASANT VALLEY, ROCK ISLAND, SPRINGBROOK, TRUAX, TWELVE MILE, AND WEST BANK	WILLIAMS COUNTY			01/02/50	05/02/95	No					
380319#	WILLISTON, CITY OF	WILLIAMS COUNTY	05/16/78	09/01/87	08/05/10	09/01/87	No					
380011#	WILLOW CITY, CITY OF	BOTTINEAU COUNTY	11/15/74	09/28/79	09/02/09	09/28/79	No					
380337#	WILLOW CREEK, TOWNSHIP OF	MCHENRY COUNTY	09/18/87	09/18/87	07/18/11	09/18/87	No					
	WILTON, CITY OF	BURLEIGH COUNTY/MCLEAN COUNTY	11/14/75	07/19/05	06/06/24(>)		No					
380212	WIMBLEDON, CITY OF	BARNES COUNTY	02/14/75	02/20/08	(NSFHA)	04/25/97	No					
	WING, CITY OF	BURLEIGH COUNTY	06/27/75	08/19/80	06/06/24(>)		No					
	WISER, TOWNSHIP OF	CASS COUNTY		07/16/80	12/18/84	07/16/80	No					
380053	WISHEK, CITY OF	MCINTOSH COUNTY	06/28/74	09/01/87	09/01/87(L)	09/01/87	No					

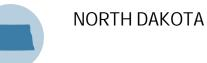




CID	Community Name	County	Init FHBM Identified			0	Tribal	CRS Entry Date	Curr Eff Date	% Disc SFHA	% Disc Non SFHA
380305#	WYNDMERE, CITY OF	RICHLAND COUNTY		12/18/09	(NSFHA)	02/16/10	No				
380667#	WYNDMERE, TOWNSHIP OF	RICHLAND COUNTY		12/18/09	12/18/09(M)	12/11/85	No				
380068A	ZAP, CITY OF	MERCER COUNTY	12/27/74	07/16/79	10/16/15	07/16/79	No				
Sum	mary:										

•	
Total In Flood Program	338
Total In Emergency Program	9
Total In the Regular Program	329
Total In Regular Program with No Special Flood Hazard	84
Total In Regular Program But Minimally Flood Prone	68





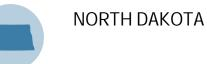
CID	Community Name	County		Init FIRM Identified		Sanction Date	Tribal	CRS Entry Date	Curr Eff Date	% Disc SFHA	% Disc Non SFHA
380418D	ADAMS TOWNSHIP, TOWNSHIP OF	WALSH COUNTY		11/02/12	11/02/12	11/02/13	No				
	ADAMS TOWNSHIP IS LOCATED ON WALSH COUNTY FIRM PANELS 38099C0280D; 38099C0300D; 38099C0315D; 38099C0325D; 38099C0575D; 38099C0600D										
380152#	ADAMS, CITY OF	WALSH COUNTY	07/25/75	11/02/12	11/02/12	07/25/76	No				
380727E	AKRA TOWNSHIP, TOWNSHIP OF	PEMBINA COUNTY		04/19/16	04/19/16	04/19/17	No				
	AKRA TOWNSHIP IS LOCATED ON PEMBINA COUNTY FIRM PANELS 38067C0400E; 38067C0415F; 38067C0416F; 38067C0418F; 38067C0575E; 38067C0600E										
380729D	ALICETON TOWNSHIP, TOWNSHIP OF	RANSOM COUNTY		01/19/11	01/19/11	01/19/12	No				
	ALICETON TOWNSHIP IS LOCATED ON RANSOM COUNTY FIRM PANELS 38073C0625D; 38073C0630D; 38073C0635D; 38073C0650D										
380154#	ANAMOOSE, CITY OF	MCHENRY COUNTY	01/17/75	10/14/80	07/18/11	07/17/89(S)	No				
385441E	ARVILLA TOWNSHIP, TOWNSHIP OF	GRAND FORKS COUNTY		12/17/10	12/17/10	12/17/11	No				
	ARVILLA TOWNSHIP IS LOCATED ON GRAND FORKS COUNTY FIRM PANELS 38035C0500E; 38035C0525E; 38035C0700E; 38035C0725E										
380730D	BALE TOWNSHIP, TOWNSHIP OF	RANSOM COUNTY		01/19/11	01/19/11	01/19/12	No				
	BALE TOWNSHIP IS LOCATED ON RANSOM COUNTY FIRM PANELS 38073C0600D;38073C0625D										
380256A		CASS COUNTY	12/01/81	09/27/85	01/16/15	01/20/15(S)	No				
	Use Fargo (CID 385364) or West Fargo (CID 380024).										
380412D		RICHLAND COUNTY		12/18/09	12/18/09	12/18/10	No				
	BARNEY TOWNSHIP IS LOCATED ON RICHLAND COUNTY FIRM PANELS 38077C0495D; 38077C0520D; 38077C0525D; 38077C0675D; 38077C0700D										
385408E	BEAULIEU TOWNSHIP, TOWNSHIP OF	PEMBINA COUNTY		04/19/16	04/19/16	04/19/17	No				
	BEAULIEU TOWNSHIP IS LOCATED ON PEMBINA COUNTY FIRM PANELS 38067C0375E; 38067C0400E; 38067C0550E; 38067C0575E										
380397A	BETHEL TOWNSHIP, TOWNSHIP OF	TOWNER COUNTY		01/19/01	01/19/01	01/19/02	No				
	BETHEL TOWNSHIP IS LOCATED ON TOWNER COUNTY FIRM PANELS 38095C0675A; 38095C0700A; 38095C0800A; 38095C0825A										
380731D	BIG BEND TOWNSHIP, TOWNSHIP OF	RANSOM COUNTY		01/19/11	01/19/11	01/19/12	No				
	BIG BEND TOWNSHIP IS LOCATED ON RANSOM COUNTY FIRM PANELS 38073C0433D;38073C0435D;38073C0441D;3 8073C0445D;38073C0455D;38073C0460D;38 073C0465D;38073C0470D;38073C0625D;380 73C0630D;38073C0635D										
385451C	BLANCHARD TOWNSHIP, TOWNSHIP OF	TRAILL COUNTY		10/16/15	10/16/15	10/16/16	No				
	BLANCHARD TOWNSHIP IS LOCATED ON TRAILL COUNTY FIRM PANELS 38097C0350C; 38097C0375C; 38097C0500C; 38097C0525C										
385452C	BLOOMFIELD TOWNSHIP, TOWNSHIP OF	TRAILL COUNTY		10/16/15	10/16/15	10/16/16	No				
	BLOOMFIELD TOWNSHIP IS LOCATED ON TRAILL COUNTY FIRM PANELS 38097C0375C; 38097C0390C; 38097C0525C; 38097C0550C										





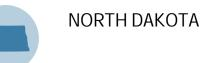
CID	Community Name	County	Init FHBM Identified	Init FIRM Identified		Sanction Date	Tribal	CRS Entry Date	Curr Eff Date	% Disc SFHA	% Disc Non SFHA
385453	BOHNSACK TOWNSHIP, TOWNSHIP OF	TRAILL COUNTY		04/16/09	04/16/09	04/16/10	No				
	BOHNSACK TOWNSHIP IS LOCATED ON TRAILL COUNTY FIRM PANELS 38097C0525C; 38097C0550C; 38097C0675C; 38097C0700C										
380396D	BOYD TOWNSHIP, TOWNSHIP OF	BURLEIGH COUNTY		08/04/14	08/04/14	08/04/15	No				
	BOYD TOWNSHIP IS LOCATED ON BURLEIGH COUNTY FIRM PANELS 38015C0840D; 38015C0845C; 38015C0875C; 38015C1025C; 38015C1050C										
380703#	BRINSMADE, CITY OF	BENSON COUNTY		12/20/00	04/16/09	12/20/01	No				
380163A	CARSON, CITY OF	GRANT COUNTY		11/16/23	11/16/23	11/16/24	No				
385390	CASTLE ROCK TOWNSHIP, TOWNSHIP OF	HETTINGER COUNTY		03/02/12	03/02/12	03/02/13	No				
	CASTEL ROCK TOWNSHIP IS LOCATED ON HETTINGER COUNTY FIRM PANELS 38041C0725D; 38041C0726D; 38041C0727D; 38041C0730D; 38041C0731D; 38041C0735D; 38041C0750D										
380432D	COBURN TOWNSHIP, TOWNSHIP OF	RANSOM COUNTY		01/19/11	01/19/11	01/19/12	No				
	COBURN TOWNSHIP IS LOCATED ON RANSOM COUNTY FIRM PANELS 38073C0150D;38073C0175D;38073C0310D;3 8073C0320D;38073C0340D;38073C0345D;38 073C0350D										
380402D	DE GROAT TOWNSHIP, TOWNSHIP OF	RAMSEY COUNTY		06/20/01	06/20/01	06/20/02	No				
	DE GROAT TOWNSHIP IS LOCATED ON RAMSEY COUNTY FIRM PANELS 38071C0125D; 38071C0150D										
385407F		MCHENRY COUNTY		07/19/11	07/19/11	07/19/12	No				
	DEEP RIVER TOWNSHIP IS LOCATED ON MCHENRY COUNTY FIRM PANELS 38049C0050F; 38049C0070F; 38049C0075F; 38049C0200F; 38049C0210F; 38049C0225F										
380413D	DEXTER TOWNSHIP, TOWNSHIP OF	RICHLAND COUNTY		12/18/09	12/18/09	12/18/10	No				
	DEXTER TOWNSHIP IS LOCATED ON RICHLAND COUNTY FIRM PANELS 38077C0625D; 38077C0650D; 38077C0800D; 38077C0810D; 38077C0825D										
380403D	DRY LAKE TOWNSHIP, TOWNSHIP OF	RAMSEY COUNTY		06/20/01	06/20/01	06/20/02	No				
	DRY LAKE TOWNSHIP IS LOCATED ON RAMSEY COUNTY FIRM PANELS 38071C0125D; 38071C0225D; 38071C0250D										
380419D	DUNDEE TOWNSHIP, TOWNSHIP OF	WALSH COUNTY		11/02/12	11/02/12	11/02/13	No				
	DUNDEE TOWNSHIP IS LOCATED ON WALSH COUNTY FIRM PANELS 38099C0125D; 38099C0145D; 38099C0150D; 38099C0360D; 38099C0400D										
380405D	ECKLUND TOWNSHIP, TOWNSHIP OF	BURLEIGH COUNTY		08/04/14	08/04/14	08/04/15	No				
	ECKLUND TOWNSHIP IS LOCATED ON BURLEIGH COUNTY FIRM PANELS 38015C0200C; 38015C0225C; 38015C0250C; 38015C0400D; 38015C0425C; 38015C0450C										
380420D		WALSH COUNTY		11/02/12	11/02/12	11/02/13	No				
	EDEN TOWNSHIP IS LOCATED ON WALSH COUNTY FIRM PANELS 38099C0650D; 38099C0665D; 38099C0675D; 38099C0910D; 38099C0935D; 38099C0950D					11/02/10					
385442E	ELKMOUNT TOWNSHIP, TOWNSHIP OF	GRAND FORKS COUNTY		12/17/10	12/17/10	12/17/11	No				
	ELKMOUNT TOWNSHIP IS LOCATED ON GRAND FORKS COUNTY FIRM PANELS 38035C0025E; 38035C0050E; 38035C0225E; 38035C0250E										





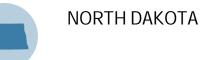
CID	Community Name	County	Init FHBM Identified	Init FIRM Identified		Sanction Date	Tribal	CRS Entry Date	Curr Eff Date	% Disc SFHA	% Disc Non SFHA
380630E	ELM GROVE TOWNSHIP, TOWNSHIP OF	GRAND FORKS COUNTY		12/17/10	12/17/10	12/17/11	No				
	ELM GROVE TOWNSHIP IS LOCATED ON GRAND FORKS COUNTY FIRM PANELS 38035C0250E; 38035C0275E; 38035C0300E; 38035C0450E; 38035C0475E; 38035C0500E										
380414D		RICHLAND COUNTY		12/18/09	12/18/09	12/18/10	No				
	ELMA TOWNSHIP IS LOCATED ON RICHLAND COUNTY FIRM PANELS 38077C0850D; 38077C0875D; 38077C1025D; 38077C1050D										
385454D		TRAILL COUNTY		10/16/15	10/16/15	10/16/16	No				
	ERVIN TOWNSHIP IS LOCATED ON TRAILL COUNTY FIRM PANELS 38097C0250C; 38097C0275D; 38097C0400C; 38097C0425D										
380401G	FARGO TOWNSHIP, TOWNSHIP OF	CASS COUNTY		01/16/15	01/16/15	01/16/16	No				
	FARGO TOWNSHIP IS LOCATED ON CASS COUNTY FIRM PANEL 38017C0583G										
385410E		PEMBINA COUNTY		05/03/11	05/03/11	05/03/12	No				
	FELSON TOWNSHIP IS LOCATED ON PEMBINA COUNTY FIRM PANELS 38067C0100E; 38067C0245E; 38067C0250E; 38067C0255E; 38067C0256E; 38067C0265E; 38067C0275E										
380227A	FINLEY, CITY OF	STEELE COUNTY	02/14/75	09/21/23	09/21/23	02/14/76	No				
380170#	FORDVILLE, CITY OF	WALSH COUNTY	06/04/76	11/02/12	11/02/12	06/04/77	No				
385443D	FORT RANSOM TOWNSHIP, TOWNSHIP OF	RANSOM COUNTY		01/19/11	01/19/11	01/19/12	No				
	FORT RANSOM TOWNSHIP IS LOCATED ON RANSOM COUNTY FIRM PANELS 38073C0200D;38073C0212D;38073C0214D;3 8073C0215D;38073C0216D;38073C0218D;38 073C0375D;38073C0385D;38073C0400D										
380404D	FRESHWATER TOWNSHIP, TOWNSHIP OF	RAMSEY COUNTY		06/20/01	06/20/01	06/20/02	No				
	FRESHWATER TOWNSHIP IS LOCATED ON RAMSEY COUNTY FIRM PANELS 38071C0125D; 38071C0150D; 38071C0225D; 38071C0250D										
380415C	GALESBURG TOWNSHIP, TOWNSHIP OF	TRAILL COUNTY		10/16/15	10/16/15	10/16/16	No				
	GALESBURG TOWNSHIP IS LOCATED ON TRAILL COUNTY FIRM PANELS 38097C0475C; 38097C0500C; 38097C0625C; 38097C0650C										
385449D	GARBORG TOWNSHIP, TOWNSHIP OF	RICHLAND COUNTY		12/18/09	12/18/09	12/18/10	No				
	GARBORG TOWNSHIP IS LOCATED ON RICHLAND COUNTY FIRM PANELS 38077C0325D; 38077C0350D; 38077C0475D; 38077C0500D										
380348#	GARDAR, TOWNSHIP OF	PEMBINA COUNTY		05/03/11	05/03/11	05/03/12	No				
380631E	GILBY TOWNSHIP, TOWNSHIP OF GILBY TOWNSHIP IS LOCATED ON GRAND FORKS COUNTY FIRM PANELS	GRAND FORKS COUNTY		12/17/10	12/17/10	12/17/11	No				
	38035C0300E; 38035C0325E										
		STARK COUNTY	08/13/76	11/04/10	11/04/10	08/13/77	No				
380421D	GLENWOOD TOWNSHIP IS LOCATED ON WALSH COUNTY FIRM PANELS	WALSH COUNTY		11/02/12	11/02/12	11/02/13	No				
	38099C0145D; 38099C0175D; 38099C0400D; 38099C0425D										
380175A		MERCER COUNTY	06/27/75	10/16/15	10/16/15	06/27/76	No				
380392D	GRAND HARBOR TOWNSHIP, TOWNSHIP OF GRAND HARBOR TOWNSHIP IS LOCATED	RAMSEY COUNTY		06/20/01	06/20/01	06/20/02	No				
	ON RAMSEY COUNTY FIRM PANELS										





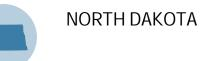
CID	Community Name	County		Init FIRM Identified			Tribal	CRS Entry Date	Curr Eff Date	% Disc SFHA	% Disc Non SFHA
	38071C0225D; 38071C0250D; 38071C0325D; 38071C0330D										
385444D	HANSON TOWNSHIP, TOWNSHIP OF	RANSOM COUNTY		01/19/11	01/19/11	01/19/12	No				
	HANSON TOWNSHIP IS LOCATED ON RANSOM COUNTY FIRM PANELS 38073C0375D;38073C0385D;38073C0400D;3 8073C0550D;38073C0575D										
380112#	HEGTON, TOWNSHIP OF	GRAND FORKS COUNTY		12/17/10	12/17/10	12/17/11	No				
380416D	HILLSBORO TOWNSHIP, TOWNSHIP OF	TRAILL COUNTY		10/16/15	10/16/15	10/16/16	No				
	HILLSBORO TOWNSHIP IS LOCATED ON TRAILL COUNTY FIRM PANELS 38097C0390C; 38097C0395C; 38097C0425D; 38097C0550C; 38097C0575D										
380179#	HOOPLE, CITY OF	WALSH COUNTY	08/13/76	11/02/12	11/02/12	08/13/77	No				
	ISLEY TOWNSHIP, TOWNSHIP OF	RANSOM COUNTY		01/19/11	01/19/11	01/19/12	No				
	ISLEY TOWNSHIP IS LOCATED ON RANSOM COUNTY FIRM PANELS 38073C0550D; 38073C0575D										
380725E	JOHNSTOWN TOWNSHIP, TOWNSHIP OF	GRAND FORKS COUNTY		12/17/10	12/17/10	12/17/11	No				
	JOHNSTOWN TOWNSHIP IS LOCATED ON GRAND FORKS COUNTY FIRM PANELS 38035C0100E; 38035C0125E; 38035C0300E; 38035C0325E										
380649#	KENMARE, CITY OF	WARD COUNTY	02/23/82	01/19/00	01/19/00	02/23/83	No				
385411E	LAMOURE TOWNSHIP, TOWNSHIP OF	PEMBINA COUNTY		04/19/16	04/19/16	04/19/17	No				
	LAMOURE TOWNSHIP IS LOCATED ON PEMBINA COUNTY FIRM PANELS 38067C0195E; 38067C0200E; 38067C0225E; 38067C0375E; 38067C0400E										
	LANSFORD, TOWNSHIP OF	BOTTINEAU COUNTY		08/19/87	09/02/09	09/03/09(S)	No				
380422D	LATONA TOWNSHIP, TOWNSHIP OF LATONA TOWNSHIP IS LOCATED ON WALSH COUNTY FIRM PANELS 38099C0575D; 38099C0600D	WALSH COUNTY		11/02/12	11/02/12	11/02/13	No				
380385A	LEITH, CITY OF	GRANT COUNTY		11/16/23	11/16/23	11/16/24	No				
385446D	LIBERTY TOWNSHIP, TOWNSHIP OF	RANSOM COUNTY		01/19/11	01/19/11	01/19/12	No				
	LIBERTY TOWNSHIP IS LOCATED ON RANSOM COUNTY FIRM PANELS 38073C0100D; 38073C0113D; 38073C0114D; 38073C0125D; 38073C0275D; 38073C0276D; 38073C0277D; 38073C0280D; 38073C0285D; 38073C0290D; 38073C0295D										
385402E	LIND TOWNSHIP, TOWNSHIP OF	GRAND FORKS COUNTY		12/17/10	12/17/10	12/17/11	No				
	LIND TOWNSHIP IS LOCATED ON GRAND FORKS COUNTY FIRM PANELS 38035C0650E; 38035C0675E; 38035C0700E; 38035C0875E; 38035C0900E; 38035C0925E										
380632E	LODEMA TOWNSHIP, TOWNSHIP OF	PEMBINA COUNTY		08/04/14	08/04/14	08/04/15	No				
	LODEMA TOWNSHIP IS LOCATED ON PEMBINA COUNTY FIRM PANELS 38067C0585E; 38067C0595E; 38067C0605E; 38067C0625E										
380144#	LOGAN CENTER, TOWNSHIP OF	GRAND FORKS COUNTY		12/17/10	12/17/10	12/17/11	No				
380629	LOGAN TOWNSHIP, TOWNSHIP OF	BURLEIGH COUNTY		05/03/11	05/03/11	05/03/12	No				
	LOGAN TOWNSHIP IS LOCATED ON BURLEIGH COUNTY FIRM PANELS 38015C0875C; 38015C0900C; 38015C1050C; 38015C1075C										
380140#	LORETTA, TOWNSHIP OF	GRAND FORKS COUNTY		12/17/10	12/17/10	12/17/11	No				
380054A	MCKENZIE COUNTY*	MCKENZIE COUNTY		09/02/15	09/02/15	09/02/16	No				
385439	MCKENZIE TOWNSHIP, TOWNSHIP OF	BURLEIGH COUNTY		06/20/01	06/20/01	06/20/02	No				





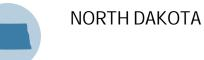
CID	Community Name	County		Init FIRM Identified			Tribal	CRS Entry Date	Curr Eff Date	Curr Class	% Disc Non SFHA
	MCKENZIE TOWNSHIP IS LOCATED ON BURLEIGH COUNTY FIRM PANELS 38015C0675C; 38015C0700C; 38015C0875C; 38015C0900C										
380633E	MIDLAND TOWNSHIP, TOWNSHIP OF	PEMBINA COUNTY		08/04/14	08/04/14	08/04/15	No				
	MIDLAND TOWNSHIP IS LOCATED ON PEMBINA COUNTY FIRM PANELS 38067C0650E; 38067C0675E; 38067C0850E; 38067C0875E										
380391D	MINNEWAUKAN TOWNSHIP, TOWNSHIP OF	RAMSEY COUNTY		06/20/01	06/20/01	06/20/02	No				
	MINNEWAUKAN TOWNSHIP IS LOCATED ON RAMSEY COUNTY FIRM PANELS 38071C0250D; 38071C0275C; 38071C0350D; 38071C0375D										
385384D	MISSOURI TOWNSHIP, TOWNSHIP OF	BURLEIGH COUNTY		08/04/14	08/04/14	08/04/15	No				
2050055	MISSOURI TOWNSHIP IS LOCATED ON BURLEIGH COUNTY FIRM PANELS 38015C0980D; 38015C1000C; 38015C1025C			00/04/14	00/04/44	00/01/45					
385385D	NAUGHTON TOWNSHIP, TOWNSHIP OF NAUGHTON TOWNSHIP IS LOCATED ON BURLEIGH COUNTY FIRM PANELS 38015C0625D; 38015C0650C	BURLEIGH COUNTY		08/04/14	08/04/14	08/04/15	No				
380360		PEMBINA COUNTY		06/06/09	06/06/09	06/06/10	No				
380395F	NELSON TOWNSHIP, TOWNSHIP OF	BARNES COUNTY		02/06/08	02/06/08	02/06/09	No				
	NELSON TOWNSHIP IS LOCATED ON BARNES COUNTY FIRM PANELS 38003C0620F; 38003C0640F; 38003C0650F; 38003C0785F; 38003C0803F; 38003C0804F; 38003C0805F; 38003C0810F										
380242#	NEW ENGLAND, CITY OF	HETTINGER COUNTY	07/16/76	03/02/12	03/02/12	07/16/77	No				
380190A	NEW LEIPZIG, CITY OF	GRANT COUNTY		11/16/23	11/16/23	11/16/24	No				
380390	NEWBRE TOWNSHIP, TOWNSHIP OF	RAMSEY COUNTY		12/17/10	12/17/10	12/17/11	No				
	NEWBRE TOWNSHIP IS LOCATED ON RAMSEY COUNTY FIRM PANELS 38071C0175C;38071C0275C										
380394D	NORTH CREEL TOWNSHIP, TOWNSHIP OF	RAMSEY COUNTY		06/20/01	06/20/01	06/20/02	No				
	NORTH CREEL TOWNSHIP IS LOCATED ON RAMSEY COUNTY FIRM PANELS 38071C0250D; 38071C0330D; 38071C0350D										
385447D	NORTHLAND TOWNSHIP, TOWNSHIP OF	RANSOM COUNTY		01/19/11	01/19/11	01/19/12	No				
	NORTHLAND TOWNSHIP IS LOCATED ON RANSOM COUNTY FIRM PANELS 38073C0025D; 38073C0050D; 38073C0200D; 38073C0205D; 38073C0210D; 38073C0212D; 38073C0215D; 38073C0216D										
380431E	NORTHWOOD TOWNSHIP, TOWNSHIP OF	GRAND FORKS COUNTY		12/17/10	12/17/10	12/17/11	No				
	NORTHWOOD TOWNSHIP IS LOCATED ON GRAND FORKS COUNTY FIRM PANELS 38035C0700E; 38035C0725E; 38035C0925E; 38035C0950E										
380423D		WALSH COUNTY		11/02/12	11/02/12	11/02/13	No				
	NORTON TOWNSHIP IS LOCATED ON WALSH COUNTY FIRM PANELS 38099C0600D; 38099C0610D; 38099C0620D; 38099C0625D										
		BENSON COUNTY		06/20/01	04/16/09	06/20/02	No				
380398D		RAMSEY COUNTY		06/20/01	06/20/01	06/20/02	No				
	ODESSA TOWNSHIP IS LOCATED ON RAMSEY COUNTY FIRM PANELS 38071C0350D; 38071C0375D; 38071C0450D										
		RANSOM COUNTY		01/19/11	01/19/11	01/19/12	No				





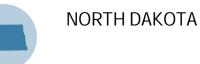
CID	Community Name	County		Init FIRM Identified		Sanction Date	Tribal	CRS Entry Date	Curr Eff Date	% Disc SFHA	% Disc Non SFHA
	OWEGO TOWNSHIP IS LOCATED ON RANSOM COUNTY FIRM PANELS 38073C0320D; 38073C0340D; 38073C0345D; 38073C0485D; 38073C0525D										
385386D	PAINTED WOODS TOWNSHIP, TOWNSHIP OF	BURLEIGH COUNTY		08/04/14	08/04/14	08/04/15	No				
	PAINTED WOODS TOWNSHIP IS LOCATED ON BURLEIGH COUNTY FIRM PANELS 38015C0175D; 38015C0200C; 38015C0375D; 38015C0400D										
380288#		PEMBINA COUNTY	04/27/82	05/03/11	05/03/11	04/27/83	No				
380406D	PELICAN TOWNSHIP, TOWNSHIP OF	RAMSEY COUNTY		06/20/01	06/20/01	06/20/02	No				
	PELICAN TOWNSHIP IS LOCATED ON RAMSEY COUNTY FIRM PANELS 38071C0225D; 38071C0325D										
380424D	PERTH TOWNSHIP, TOWNSHIP	WALSH COUNTY		11/02/12	11/02/12	11/02/13	No				
	PERTH TOWNSHIP IS LOCATED ON WALSH COUNTY FIRM PANELS 38099C0575D; 38099C0600D; 38099C0850D; 38099C0875D										
385382D	POPLAR GROVE TOWNSHIP, TOWNSHIP OF	RAMSEY COUNTY		06/20/01	06/20/01	06/20/02	No				
	POPLAR GROVE TOWNSHIP IS LOCATED ON RAMSEY COUNTY FIRM PANELS 38071C0325D;38071C0330D; 38071C0350D; 38071C0400C										
380196#	PORTAL, CITY OF	BURKE COUNTY	02/07/75	05/26/81	05/26/81	09/06/89(S)	No				
380407D	PRESTON TOWNSHIP, TOWNSHIP OF	RANSOM COUNTY		01/19/11	01/19/11	01/19/12	No				
	PRESTON TOWNSHIP IS LOCATED ON RANSOM COUNTY FIRM PANELS 38073C0050D; 38073C0075D; 38073C0210D; 38073C0216D; 38073C0220D; 38073C0230D; 38073C0235D; 38073C0240D; 38073C0245D										
380408D		RANSOM COUNTY		01/19/11	01/19/11	01/19/12	No				
	SCOVILLE TOWNSHIP IS LOCATED ON										
	RANSOM COUNTY FIRM PANELS 38073C0470D; 38073C0490D; 38073C0495D; 38073C0635D; 38073C0675D										
380203A	SHARON, CITY OF	STEELE COUNTY	02/14/75	09/21/23	09/21/23	02/14/76	No				
380409D	SHENFORD TOWNSHIP, TOWNSHIP OF	RANSOM COUNTY		01/19/11	01/19/11	01/19/12	No				
	SHENFORD TOWNSHIP IS LOCATED ON RANSOM COUNTY FIRM PANELS 38073C0295D; 38073C0315D; 38073C0320D; 38073C0460D; 38073C0470D; 38073C0480D; 38073C0485D; 38073C0490D; 38073C0495D										
385450D	SHEYENNE TOWNSHIP, TOWNSHIP OF	RICHLAND COUNTY		12/18/09	12/18/09	12/18/10	No				
	SHEYENNE TOWNSHIP IS LOCATED ON RICHLAND COUNTY FIRM PANELS 38077C0145D; 38077C0165D; 38077C0170D; 38077C0300D; 38077C0325D										
380425D		WALSH COUNTY		11/02/12	11/02/12	11/02/13	No				
	SILVESTA TOWNSHIP IS LOCATED ON WALSH COUNTY FIRM PANELS 38099C0050D; 38099C0075D; 38099C0280D;										
280200E	38099C0300D; 38099C0325D SPRING CREEK TOWNSHIP, TOWNSHIP OF			02/06/08	02/06/08	02/06/09	No				
20024AL	SPRING CREEK TOWNSHIP, TOWNSHIP OF SPRING CREEK TOWNSHIP IS LOCATED ON			02/00/08	02/00/08	02/00/09	NO				
	BARNES COUNTY FIRM PANELS 38003C0766F; 38003C0768F; 38003C0775F; 38003C0785F; 38003C0795F; 38003C0800F										
380410D	SPRINGER TOWNSHIP, TOWNSHIP OF	RANSOM COUNTY		01/19/11	01/19/11	01/19/12	No				
	SPRINGER TOWNSHIP IS LOCATED ON RANSOM COUNTY FIRM PANELS 38073C0216D; 38073C0218D; 38073C0220D;										





CID	Community Name	County	Init FHBM Identified	Init FIRM Identified		Sanction Date	Tribal	CRS Entry Date	Curr Eff Date	% Disc SFHA	% Disc Non SFHA
	38073C0240D; 38073C0245D; 38073C0385D; 38073C0405D; 38073C0410D										
380634E	ST JOSEPH TOWNSHIP, TOWNSHIP OF	PEMBINA COUNTY		08/04/14	08/04/14	08/04/15	No				
	ST JOSEPH TOWNSHIP IS LOCATED ON PEMBINA COUNTY FIRM PANELS 38067C0225E; 38067C0245E; 38067C0250E										
380249B	ST. THOMAS, CITY OF	PEMBINA COUNTY	02/21/75	05/03/11	04/19/16	02/21/76	No				
380361B	ST. THOMAS, TOWNSHIP OF	PEMBINA COUNTY		05/03/11	04/19/16	05/03/12	No				
380306#	STAFFORD, TOWNSHIP OF	RENVILLE COUNTY	12/02/80	03/01/87	03/01/87	12/02/87(W)	No				
380250A	STANTON, CITY OF	MERCER COUNTY	04/02/76	10/16/15	10/16/15	04/02/77	No				
380400D	STEVENS TOWNSHIP, TOWNSHIP OF	RAMSEY COUNTY		06/20/01	06/20/01	06/20/02	No				
	STEVENS TOWNSHIP IS LOCATED ON RAMSEY COUNTY FIRM PANEL 38071C0375D										
385405E	STRABANE TOWNSHIP, TOWNSHIP OF	GRAND FORKS COUNTY		12/17/10	12/17/10	12/17/11	No				
	STRABANE TOWNSHIP IS LOCATED ON GRAND FORKS COUNTY FIRM PANELS 38035C0075E; 38035C0100E; 38035C0275E; 38035C0300E										
380411D	SYDNA TOWNSHIP, TOWNSHIP OF	RANSOM COUNTY		01/19/11	01/19/11	01/19/12	No				
	SYDNA TOWNSHIP IS LOCATED ON RANSOM COUNTY FIRM PANELS 38073C0635D; 38073C0650D; 38073C0675D										
380635E	THINGVALLA TOWNSHIP, TOWNSHIP OF	PEMBINA COUNTY		08/04/14	08/04/14	08/04/15	No				
	THINGVALLA TOWNSHIP IS LOCATED ON PEMBINA COUNTY FIRM PANELS 38067C0550E; 38067C0561E; 38067C0562E; 38067C0563E; 38067C0564E; 38067C0575E										
380426D	TIBER TOWNSHIP, TOWNSHIP OF	WALSH COUNTY		11/02/12	11/02/12	11/02/13	No				
	TIBER TOWNSHIP IS LOCATED ON WALSH COUNTY FIRM PANELS 38099C0075D; 38099C0100D; 38099C0325D; 38099C0350D										
380253#		MCHENRY COUNTY	01/31/75	01/19/00	07/18/11	01/31/76	No				
		RANSOM COUNTY		01/19/11	01/19/11	01/19/12	No				
	Township of Tuller is located on Ransom County FIRM dated 1/19/2011 panels 38073C0245D;38073C0275D;38073C0410D;3 8073C0429D;38073C0430D; 38073C0433D;38073C0435D. The township is incorporated with land use authority and lies just north of the Town of L isbon										
380427D	VERNON TOWNSHIP, TOWNSHIP OF	WALSH COUNTY		11/02/12	11/02/12	11/02/13	No				
	VERNON TOWNSHIP IS LOCATED ON WALSH COUNTY FIRM PANELS 38099C0610D; 38099C0620D; 38099C0650D										
380428D	VESTA TOWNSHIP, TOWNSHIP OF	WALSH COUNTY		11/02/12	11/02/12	11/02/13	No				
	VESTA TOWNSHIP IS LOCATED ON WALSH COUNTY FIRM PANELS 38099C0325D; 38099C0350D; 38099C0600D; 38099C0610D; 38099C0625D										
385387E	WALLE TOWNSHIP, TOWNSHIP OF	GRAND FORKS COUNTY		12/17/10	12/17/10	12/17/11	No				
	WALLE TOWNSHIP IS LOCATED ON GRAND FORKS COUNTY FIRM PANELS 38035C0776E; 38035C0777E; 38035C0780E; 38035C0781E; 38035C0782E; 38035C0785E; 38035C0786E; 38035C0787E; 38035C0788E; 38035C0789E; 38035C0795E; 38035C0801E; 38035C0803E; 38035C0815E; 38035C08 20E										
380429D	WALSH CENTRE TOWNSHIP, TOWNSHIP OF	WALSH COUNTY		11/02/12	11/02/12	11/02/13	No				
	WALSH CENTRE TOWNSHIP IS LOCATED ON WALSH COUNTY FIRM PANELS 38099C0700D; 38099C0717D; 38099C0720D;										





Communities Not in the National Flood Program

CID	Community Name	County		Init FIRM Identified			Tribal	CRS Entry Date	Curr Eff Date	% Disc SFHA	% Disc Non SFHA
	38099C0725D										
385388E	WASHINGTON TOWNSHIP, TOWNSHIP OF	GRAND FORKS COUNTY		12/17/10	12/17/10	12/17/11	No				
	WASHINGTON TOWNSHIP IS LOCATED ON GRAND FORKS COUNTY FIRM PANELS 38035C0725E; 38035C0750E; 38035C0950E; 38035C0975E										
385389E	WHEATFIELD TOWNSHIP, TOWNSHIP OF	GRAND FORKS COUNTY		12/17/10	12/17/10	12/17/11	No				
	WHEATFIELD TOWNSHIP IS LOCATED ON GRAND FORKS COUNTY FIRM PANELS 38035C0275E; 38035C0300E										
380430D	WING TOWNSHIP, TOWNSHIP OF	BURLEIGH COUNTY		08/04/14	08/04/14	08/04/15	No				
	WING TOWNSHIP IS LOCATED ON BURLEIGH COUNTY FIRM PANELS 38015C0293D; 38015C0294D; 38015C0300C; 38015C0325C; 38015C0500C; 38015C0525C										
380417C	WOLD TOWNSHIP, TOWNSHIP OF	TRAILL COUNTY		10/16/15	10/16/15	10/16/16	No				
	WOLD TOWNSHIP IS LOCATED ON TRAILL COUNTY FIRM PANELS 38097C0225C; 38097C0250C; 38097C0375C; 38097C0400C										
Sum	mary:										
	Total Not in Flood Program Total Suspended from Emerger		114 0	ļ							

Total Suspended from Emergency Program	0
Total Suspended from Regular Program	4
Total Withdrawn Communities Not In Program	1
Total Not In Program With Hazard Area Identified	114
Total Not In Program With Hazard Area Identified < 1 Year	3

Legend:

- (E) Indicates Entry In Emergency Program
- NSFHA No Special Flood Hazard Area All Zone C
 - (>) Date of Current Effective Map is after the Date of This Report
 - N/A Not Applicable At This Time
 - (S) Suspended Community
 - (W) Withdrawn Community
 - (M) No Elevation Determined All Zone A, C and X
 - (L) Original FIRM by Letter All Zone A, C and X